# THE BUTTE RESEARCH NATURAL AREA

Supplement 261

Sarah E. Greene and Larry R. Scofield<sup>2</sup>

The Research Natural Area described in this supplement is administered by the Bureau of Land Management, U.S. Department of the Interior. Bureau of Land Management Research Natural Areas are administered by District Offices that are organizational subdivisions of their State Offices. Scientists wishing to use these Research Natural Areas (RNA) in Oregon and Washington should contact the District Manager of the district in which the Research Natural Area is located.

The Butte Research Natural Area is part of a Federal system of such tracts established for research and educational purposes. Each RNA constitutes a site where natural features are preserved for scientific purposes and natural processes are allowed to dominate. Their main purposes are to provide:

- Baseline areas against which effects of human activities can be measured;
- Sites for study of natural processes in undisturbed ecosystems; and
- 3. Gene pool preserves for all types of organisms, especially rare and endangered types.

The Federal system is outlined in "A Directory of the Research Natural Areas on Federal Lands of the United States of America."

<sup>1</sup> Supplement No. 26 to "Federal Research Natural Areas in Oregon and Washington: A Guidebook for Scientists and Educators," by Jerry F. Franklin, Frederick C. Hall, C.T. Dyrness, and Chris Maser (Portland, OR: U.S. Department of Agriculture, Forest Service, Pacific Northwest Forest and Range Experiment Station; 1972. 498 p.).

<sup>2</sup> Sarah E. Greene is a research forester, U.S. Department of Agriculture, Forest Service, Pacific Northwest Research Station, Corvallis, Oregon. Larry R. Scofield is a Wildlife Biologist/Botanist, Bureau of Land Management, Salem, Oregon.

<sup>3</sup> Federal Committee on Ecological Reserves. 1977. A directory of the Research Natural Areas on Federal lands of the United States of America. Washington, DC: U.S. Department of Agriculture, Forest Service.

Of the 105 Federal Research Natural Areas established in Oregon and Washington, 45 are described in "Federal Research Natural Areas in Oregon and Washington: A Guidebook for Scientists and Educators" (see footnote 1). Supplements to the guidebook describe additions to the system.

The guiding principle in management of Research Natural Areas is to prevent unnatural encroachments or activities that directly or indi/rectly modify ecological processes. Logging and uncontrolled grazing are not allowed, for example, nor is public use that might impair scientific or educational values. Management practices necessary for maintenance of ecosystems may be allowed.

Federal Research Natural Areas provide a unique system of publicly owned and protected examples of undisturbed ecosystems where scientists can conduct research with minimal interference and reasonable assurance that investments in long-term studies will not be lost to logging, land development, or similar activities. In return, a scientist wishing to use a Research Natural Area is obligated to:

- Obtain permission from the appropriate administering agency before using the area;<sup>4</sup>
- Abide by the administering agency's regulations governing use, including specific limitations on the type of research, sampling methods, and other procedures; and
- Inform the administering agency on progress of the research, published results, and disposition of collected materials.

1

<sup>&</sup>lt;sup>4</sup> Seven agencies cooperate in this program in the Pacific Northwest: Army Corps of Engineers; U.S. Department of Agriculture—Forest Service; U.S. Department of the Interior—Bureau of Land Management; Fish and Wildlife Service; and National Park Service; U.S. Department of Energy; and U.S. Department of Defense.

The purpose of these limitations is to:

- 1. Ensure that the scientific and educational values of the tract are not impaired;
- Accumulate a documented body of knowledge about the tract; and
- 3. Avoid conflict between studies.

Research must be essentially nondestructive; destructive analysis of vegetation is generally not allowed, nor are studies requiring extensive modification of the forest floor or extensive excavation of soil. Collection of plant and animal specimens should be restricted to the minimum necessary to provide voucher specimens and other research needs. Under no circumstances may collecting significantly reduce population levels of species. Collecting must also be carried out in accordance with applicable State and Federal agency regulations. Within these broad guidelines, appropriate uses of Research Natural Areas are determined by the administering agency.

# THE BUTTE RESEARCH NATURAL AREA

A small, basalt ridge on the west edge of the Willamette Valley dominated by *Pseudotsuga menziesii*<sup>5</sup> plant communities.

The Butte Research Natural Area (RNA) is a small, basalt ridge in the ecotone of the Willamette Valley and the Oregon Coast Range Physiographic Provinces. The top of the ridge supports a moist, lush herbaceous community with an overstory of Pseudotsuga menziesii. The east- and west-facing slopes are dominated by P. menziesii, Abies grandis, Acer macrophyllum, and Polystichum munitum. Ages of the stands are mixed. Though the RNA is not unique and is very small, it is one of the few remaining stands of relatively undisturbed (by logging) timber amidst primarily agricultural land. Ninety-four blown down trees were removed along the east edge of the RNA in 1967.

The 16-hectare area is in Yamhill County, Oregon, and is administered by the Yamhill Resource Area of the Salem District, Bureau of Land Management (BLM). The RNA comprises the NW1/4 of the SW1/4 sec. 19, T. 4 S., R. 5 W. of the Willamette Meridian (Lat. 45° 13' N.; long. 123° 18' W.).

### Access and Accommodations

The Butte RNA is 8 air miles due west of McMinnville, OR, and lies between the North and South Forks of the Yamhill River (fig. 1). Permission to visit The Butte must be obtained from the owners of the S4 Ranch; contact the Salem BLM District Office for more information. At the intersection of route U.S. 99W and route 18 just south of McMinnville, turn west on Old Sheridan Road (old highway 18), travel 1.2 miles and turn north (right) on Peavine Road. Peavine Road remains paved for 7 miles where it turns to gravel; at this point drive 0.2 mile and turn left (south) on Bennette Road. Follow this road through the gate for the S4 Ranch; cross two cattle guards and park behind the green building at the end of the gravel road, about 0.7 mile from the S4 Ranch gate. Proceed on foot following an old country road for about 0.2 mile where you enter intact forest that is BLM land. The road continues through the

northwest corner of The Butte RNA. It is easiest to walk up the northwest edge, about 10 meters after crossing onto BLM land, to approach the ridgetop.

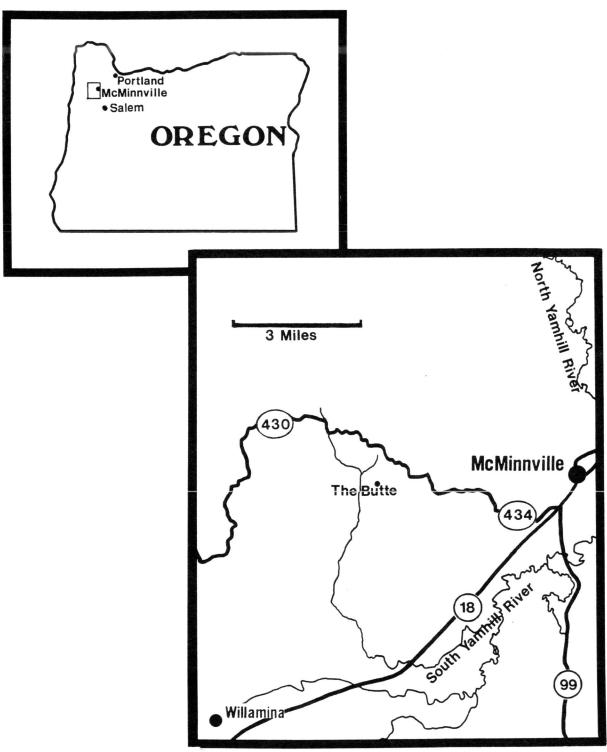
#### **Environment**

The Butte RNA lies on the east edge of the foothills of the Oregon Coast Range. Elevation ranges from 300 to 410 meters, considerably lower than most of the Coast Range, but well above the Willamette Valley floor (elevation of McMinnville is 48 m). The top of The Butte is broad and gently sloping. West- and east-facing slopes break off sharply, as much as 80 to 90 percent in some places. This is especially true toward the south end; slopes at the north end break off more gently. The east-facing slopes remain fairly steep until a wet toeslope is reached at the bottom. The westfacing slopes break steeply, but become more gentle within 10-15 m. At this break, the topography begins to level off, becoming rather broken and uneven.


There are two small areas of slope failure on the east side (fig. 2). Soil creep above these failures occurs as the slope breaks off from the ridge. Trees with pistol butts are evidence of this. The failures themselves are steep and dish-shaped. Acer macrophyllum is the only tree growing on these slumps; the understory is dominated by Polystichum munitum.

A modified marine climate dominates the area with large-scale air movement coming from the west. The influence of marine air tends to moderate temperatures and results in fairly similar average temperatures on the valley floor, in the foothills of the Coast Range, and in the central portion of the Coast Range in Yamhill County (table 2). This is not true of average annual rainfall, however. Rainfall increases significantly from the valley floor up into the Coast Range (table 2). In all three areas, 70 percent of the rain

<sup>&</sup>lt;sup>5</sup> Table 1 contains a partial list of plants found in The Butte Research Natural Area.



 ${\it Figure~1-Location~of~The~Butte~Research~Natural~Area, in~west-central~Oregon.}$ 



 $Figure\ 2-East\ slope\ of\ The\ Butte\ Research\ Natural\ Area\ above\ a\ slope\ failure.\ Note\ pistol-butted\ trees.$ 


occurs between November and March; 5 to 10 percent occurs from June through August.

The soils on the top of the ridge differ in depth over the fractured basalt. Soils deepen to as much as 40 centimeters as they extend away from the ridge noses on the north and south ends. The soils on the ridge noses are shallow, 1-10 cm, and were formed primarily from organic accumulation. Fractured basalt reaches the surface in these areas, thereby contributing to poor moisture-holding capacity. As the slopes break off to the west and east, the soils become nonskeletal (less than 35 percent rock by volume of soil) and deeper. The Butte soils mapped by the Soil Conservation Service include Melby, Olyic, and Jory soil series, which are generally deep, dry to moist, nonskeletal soils.

## Vegetation

The north-south trending ridge on The Butte is narrower at the north end and broadens considerably, sloping upward very gently, toward the south. A small rock outcrop dominated by mosses (table 3) is on the north end. Tree cover on this end

is comprised of Cornus nuttallii, Acer macrophyllum, and Quercus garryana. Symphoricarpus albus, Holodiscus discolor, and Corylus cornuta var. californica grow on the north end of the ridge and along the edges of the ridge where the slope begins to steepen. The rest of this broad ridge is dominated by a lush, herbaceous understory of Circaea alpina, Montia sibirica, Viola glabella, Galium aparine, Vancouveria hexandra, Thalictrum sp., Adenocaulon bicolor, Smilacina stellata, and a grass, probably a Melica (fig. 3). The canopy is closed in most places and dominated by two size classes of *Pseudotsuga menziesii* (fig. 4). There are some very large, 1-2 meters in diameter at breast height (d.b.h.), open-grown P. menziesii on the north end, along the southeast side of the ridge, and on the upper slopes of the west side of the ridge. Many trees on the north end show evidence of past fires. Toward the south edge of the ridge are a few live and dead Quercus garryana. Regeneration of trees on the ridge is practically nonexistent, save for a few scattered Abies grandis. The southern boundary opens onto a south-facing slope that was cut in the last 20 years.



 $\overline{\textit{Figure 3-Herb-dominated ridge, with shrubs on The Butte Research Natural Area.}\\$ 



Figure 4—Ridgetop in The Butte Research Natural Area with two age classes of Pseudotsuga menziesii.




Figure 5—West slope in The Butte Research Natural Area is dominated by shrubs and Polystichum munitum.

The east-facing slopes break off sharply except at the extreme south end of The Butte. Shrubs dominate the breaks and appear in a few of the canopy openings. Rosa gymnocarpa is evident in the southeast corner. Polystichum munitum covers most of the east-facing slopes and often grows up to 1.5 meters tall (See fig. 2). The tree canopy is closed and composed primarily of Pseudotsuga menziesii with some large and small Acer macrophyllum scattered about in openings; Cornus nuttallii is found nearer the top of these slopes. Regeneration of coniferous tree species appears to be absent. Franklin and Dyrness (1973) describe a P. menziesii / Acer circinatum / Polystichum munitum community on north-facing slopes of the foothills of the Willamette Valley. This may be an east-slope variation of that community. The toeslope of the east side of The Butte is the most mesic part of the RNA. This area is dominated by Rubus spectabilis, Athyrium felix-femina, and Equisetum sp.

Holodiscus discolor and Corylus cornuta var. californica inhabit the west-facing slope edges but occur only as scattered individuals on the slopes. Small patches of Gaultheria shallon grow on the upper, steep slopes. Polystichum munitum

is the most dominant understory species, though it shares dominance with *Berberis nervosa* in some areas on the lower, more gentle slopes. Other dominant herbs are *Vancouveria hexandra*, *Adenocaulon bicolor*, and *Achlys triphylla*. Both *H. discolor* and *C. cornuta* var. *californica* increase as the slope levels out (fig. 5).

Large, seemingly old, Pseudotsuga menziesii form a somewhat open canopy on the steeper west slopes that is broken intermittently by large Acer macrophyllum. As the slope becomes gentler, the large, open-grown trees are mixed with smaller P. menziesii, 10-25 centimeters d.b.h. Abies grandis is regenerating successfully, though patchily, along the entire west side; diameters range from 10 to 50 centimeters. It is interesting that *P. men*ziesii are regenerating in some areas along the southwest slopes, primarily under the larger P. menziesii. At the toeslope is a small area where the canopy opens, the large P. menziesii are less dense, and a few younger P. menziesii and numerous A. macrophyllum appear. This opening may be a small slope failure, though pistol-butted trees are not evident.

The lower southwest corner has been cut in the last 30-40 years. Stumps, with diameters ranging

from 0.5 to 2 meters, are scattered among young *P. menziesii, Abies grandis*, and *Acer macrophyllum*. *Acer macrophyllum* range in size from small saplings to trees 50 centimeters in d.b.h. Because of canopy closure, the understory is depauperate except for a few scattered *Polystichum munitum*.

The occurrence of Berberis nervosa and Gaultheria shallon on the west side indicates that the plant association here is different from that on the east side. Anderson (1967) describes two subtypes of a Pseudotsuga menziesii-Abies grandis/ Corylus cornuta var. californica-Holidiscus discolor community in his classification of some Acer circinatum communities around Mary's Peak in the Oregon Coast Range. One subtype is dominated by A. circinatum, C. cornuta, H. discolor, and Rosa gymnocarpa. With the exception of the A. circinatum, this subtype might fit the upper slopes on the west side. The second subtype includes Berberis nervosa, Polystichum munitum, several herbaceous species, and Gaultheria shallon. It is questionable whether this is the type that exists on the lower slopes, as the G. shallon is diagnostic in Anderson's type, and is really restricted to the upper slopes on the west side of The Butte. It is interesting that both plant communities used to describe the west and east sides include Acer circinatum, but that species is found sporadically only on the west side of The Butte.

It is important to consider the relation of the vegetation, especially the tree component, at The Butte to presettlement and postsettlement vegetation. Before the mid-1850s, burning by Native Americans had a profound influence on the Willamette Valley and the surrounding foothills. It is well documented that Native Americans burned much of the valley annually (Boyd 1986, Cole 1977, Johannessen 1971, Sprague and Hansen 1946, Thilenius 1968). Lightning periodically started large crown fires (Morris 1934), but burning by Native Americans can generally be described as annual underburning with fires occasionally escaping and burning far up into the Cascade or Coast Ranges. David Douglas described the vegetation along the foothills as open forest or rolling oak hills, interspersed by large Pinus ponderosa, grading into dark fircovered mountains (Johannessen 1971). Written accounts of hills around the Yamhill River describe "Brown rolling oak hills rising into the dark green fir mountains..." (Johannessen 1971). Cole (1977) surmises that Fox Hollow Research Natural Area at 215-305 meters in elevation, southwest of Eugene, was dominated before 1850 by *P. ponderosa* with *Quercus garryana* in dry areas and *Abies grandis* in more mesic areas. Surveyors in 1854 wrote about oak and fir openings with the crest of the hills heavy to timber, usually fir (Johannessen 1971).

Burning by Indians ceased and fire suppression began with the coming of settlers in the mid-1800's. Profound changes in the vegetation began to occur. The oak openings around the margins of the valley and the lower hills became dense oak woods. These areas began to be invaded by Pseudotsuga menziesii that overtopped the oaks in less than 50 years (Johannessen 1971). Cole (1977) speculates that between 1850 and 1950 Libocedrus decurrens replaced Pinus ponderosa with a concurrent increase in hardwood species like Quercus kelloggii, Acer macrophyllum, Alnus rubra, Cornus nuttalli, and Castanopsis chrysophylla. Pseudotsuga menziesii and Abies grandis became much more abundant, and after 1950, A. grandis began to replace P. menziesii as the major reproducing species, particularly in more mesic areas.

One can only speculate about the vegetation at The Butte, as a comprehensive fire analysis has never been done. Because The Butte is on the valley margin, it was probably burned often, though not annually. Notes (with no cited references or tree ages) at the Salem BLM office state that trees on the northwest slopes were established about 1800 with timber on the remaining area established around 1900. The literature does not mention a fire around 1800. Morris (1934) provides detailed discussion of destructive fires that occurred throughout the margins, foothills, and mountains surrounding the Willamette Valley in 1902. He does not provide any specific evidence for fire at The Butte, though he does describe a fire that burned north of Willamina toward Hebo. There were so many fires that summer that many may not have been reported in the newspapers.

A student at Linfield College in McMinnville

took increment cores from trees throughout The Butte but chose only those trees less than 70 centimeters d.b.h. (Reynolds 1984). She counted numerous cores that predated and postdated 1902, but no trees older than 126 years. Because there are many trees along the ridge and on the west slopes of The Butte that are much larger than 70 centimeters d.b.h., her age data are limited. Many of the larger trees have fire scars. Whether these scars represent a 1902 fire, previous fires, or Indian burning is unclear. Reynolds' data clearly show *P. menziesii* was on The Butte in 1858.

We speculate that *P. menziesii* have always been present at The Butte, though they shared the canopy with *Quercus garryana*. The hardwoods on the east and west slopes probably became more abundant after fire suppression, as has the *Abies grandis*, which appear to be quite young. The larger *P. menziesii* are concentrated on the ridge top and on the west slope. This probably indicates that the east slope forest is younger and may have been burned during the 1902 fires. The east slopes have no *Q. garryana*, whereas the west side has some dead and barely living individuals still standing.

It is hard to speculate on the understory. There is little in the literature on the understory of the hillsides. On the "rolling oak hills" (Johannessen 1971), the understory was most likely dominated by grasses. If the slopes of The Butte were once rolling oak hills, *P. menziesii* may have been codominant because of the higher elevations and the moist climate around The Butte. It is also possible that the slopes have become moister since the suppression of fire and the canopy closure by *P. menziesii*. There are few grasses at The Butte and those are predominantly on the ridgetop. The dominance of *Polystichum munitum* is probably a result of fire suppression and canopy closure.

### Fauna

The Butte RNA is a small area, not particularly diverse, and is surrounded primarily by agricultural land. Any large mammals using the area probably only pass through, with the one exception of deer. Deer trails are prevalent throughout The Butte, and because deer tend to use agricultural areas, The Butte may provide much

needed cover. A list of mammals believed to use the RNA is found in table 4. Birds in the RNA are listed in table 5, and reptiles and amphibians in table 6.

### Research

No research studies are known to be in progress on the RNA. An in-depth age analysis of the RNA would yield much about vegetative succession since the arrival of the settlers. Because the area has been relatively undisturbed by activities like logging, agriculture, or grazing, there is clearly something to be learned about the development of these communities under fire suppression.

## Maps and Aerial Photographs

The maps applicable to The Butte RNA are **Topographic**—Muddy Valley, Oregon, quadrangle, scale 1:24,000, issued by the U.S. Geological Survey in 1979; and **Geologic**—Geologic Map of Oregon West of the 121st Meridian, scale 1:500,000 (Peck 1961). The Bureau of Land Management, Salem District Office, can supply information on the most recent aerial photos and forest type maps for the area.

## **English Equivalents**

1 centimeter (cm) = 0.4 inch 1 meter (m) = 3.3 feet 1 kilometer (km) = 0.6 mile 1 hectare (ha) = 2.5 acres 9/5 °C + 32 = °F

#### Literature Cited

Anderson, Howard George. 1967. The phytosociology of some vine maple communities in the Mary's Peak watershed. Corvallis, OR: Oregon State University. 118 p. M.S. thesis.

**Boyd, Robert.** 1986. Strategies of Indian burning in the Willamette Valley. Canadian Journal of Anthropology. 5(1): 65-86.

Burt, William H.; Grossenheider, Richard P. 1976. A field guide to the mammals. 3d ed. Boston: Houghton Mifflin Company. 289 p.

- Chandler, S. Robbins; Brunn, Bertel; Zim, Herbert S. 1983. A guide to field identification: birds of North America. New York: Golden Press. 360 p.
- Cole, David. 1977. Ecosystem dynamics in the coniferous forest of the Willamette Valley, Oregon, USA. Journal of Biogeography. 4: 181-192.
- Franklin, Jerry F.; Dyrness, C.T. 1973. Natural vegetation of Oregon and Washington. Gen. Tech. Rep. PNW-8. Portland, OR: U.S. Department of Agriculture, Forest Service, Pacific Northwest Forest and Range Experiment Station. 417 p.
- Hale, Mason E., Jr.; Culberson, William Louis. 1975. A fourth checklist of the lichens of the continental United States and Canada. The Bryologist. 73(3): 499-543.
- Hitchcock, Leo C.; Cronquist, Arthur. 1976. Flora of the Pacific Northwest: an illustrated manual. Seattle: University of Washington Press. 730 p.
- Johannessen, Carl L. 1971. The vegetation of the Willamette Valley. Annals of The Association of American Geographers. 61(2): 286-302.
- Lawton, Elva. 1971. Moss flora of the Pacific Northwest. Miyazaki, Japan: Hattori Botanical Laboratory, Nichinan. 362 p.
- Morris, William G. 1934. Forest fires in western Oregon and western Washington. Oregon Historical Quarterly. 35: 313-339.
- Peck, Dallas L. 1961. Geologic map of Oregon west of the 121st meridian. Misc. Geol. Invest. Map I-325. [Location unknown]: U.S. Geologic Survey.
- Reynolds, Pamela. 1984. East and west slope effects on age structure and diameter for *Pseudotsuga menziesii*. McMinnville, OR: Biology Department, Linfield College. 15 p.

- Sprague, F. LeRoy; Hansen, Henry P. 1946. Forest succession in the McDonald Forest, Willamette Valley, Oregon. Northwest Science. 20: 89-98.
- **Stebbins, Robert C.** 1966. A field guide to western reptiles and amphibians. Boston: Houghton Mifflin Company. 279 p.
- **Stotler, Raymond; Crandall-Stotler, Barbara.** 1977. A checklist of the liverworts and hornworts of North America. The Bryologist. 80(3): 405-428.
- **Thilenius, John F.** 1968. The *Quercus garryana* forests of the Willamette Valley, Oregon. Ecology. 49: 1124-1133.

Table 1—Partial list of plants found in The Butte Research Natural Area<sup>a</sup>

Plant	Scientific name	Common name
Trees	Abies grandis (Dougl.) Forbes	Grand fir
	Acer macrophyllum Pursh	Big-leaf maple
	Alnus rubra Bong.	Red alder
	Cornus nuttallii Aud.	Pacific dogwood
	Pseudotsuga menziesii (Mirbel) Franco	Douglas fir
	Quercus garryana Dougl.	Oregon white oak
Shrubs	Acer circinatum Pursh	Vine maple
	Berberis aquifolium Pursh	Shining Oregongrape
	Berberis nervosa Pursh	Dull Oregongrape
	Corylus cornuta Marsh.	Hazelnut
	var. californica	
	Holodiscus discolor (Pursh Maxim.)	Creambush ocean-spray
	Prunus emarginata (Dougl.) Walp.	Plum
	Rhus diversiloba T. & G.	Poison oak
	Ribes lacustre (Pers.) Poir.	Swamp gooseberry
	Rosa gymnocarpa Nutt.	Baldhip rose
	Rubus parviflorus Nutt.	Thimbleberry
	Rubus spectabilis Pursh	Salmonberry
	Rubus ursinus Cham. & Schlecht.	Douglasberry
	Symphoricarpos albus (L.) Blake	Common snowberry
	Vaccinium parvifolium Smith	Red bilberry
Herbs	Achlys triphylla (Smith) DC.	Vanillaleaf
01.22	Adenocaulon bicolor Hook.	Trail-plant
	Anemone deltoidea Hook.	Threeleaf anemone
	Aquilegia formosa Fisch.	Red columbine
	Arenaria macrophylla Hook.	Bigleaf sandwort
	Asarum caudatum Lindl.	Wild ginger
	Athyrium filix-femina (L.) Roth.	Lady-fern
	Calypso bulbosa (L.) Oakes.	Fairy-slipper
	Campanula scouleri Hook.	Scouler's harebell
	Cardamine L. spp.	Bittercress
	Chrysosplenium glechomaefolium Nutt.	Western golden-carpet
	Circaea alpina L.	Enchanter's nightshade
	Circum Mill spp.	Thistle
	Corallorhiza Chat. spp.	Coral-root
	Cystopteris fragilis (L.) Bernh.	Brittle bladder-fern
	Dicentra formosa (Andr.) Walp.	Pacific bleedingheart
	Disporum hookeri (Torr.) Nicholson	Hooker fairy-bell
	and the same of th	Horsetail
	Equisetum L. spp.	
	Erythronium oregonum Applegate	Giant fawn-lily
	Fragaria vesca L.	Strawberry
	Galium aparine L.	Bedstraw
	Galium triflorum Michx.	Sweetscented bedstraw
	Geranium oregonum Howell	Western geranium
	Goodyera oblongifolia Raf.	Western rattlesnake-plantain

Table 1—Partial list of plants found in The Butte Research Natural Area<sup>a</sup>

Plant	Scientific name	Common name
	Hieracium albiflorum Hook.	White-flowered hawkweed
	Hydrophyllum tenuipes	Slender-stem waterleaf
	Iris tenax Dougl.	Oregon iris
	Lactuca L. spp.	Lettuce
	Ligusticum apiifolium (Nutt.) Gray	Celery-leaved lovage
	Linnaea borealis L.	Twinflower
	Lithophragma parviflora (Hook.) Nutt.	Smallflowered fringecup
	Melica L. spp.	Melic
	Monotropa uniflora L.	Indian-pipe
	Montia perfoliata (Donn) Howell	Miner's lettuce
	Montia sibirica (L.) Howell	Western spring beauty
	Nemophila parviflora Dougl.	Small-flowered nemophila
	Osmorhiza chilensis H. & A.	Mountain sweet-root
	Poa L. spp.	Bluegrass
	Polystichum munitum (Kaulf.) Presl	Sword-fern
	Pteridium aquilinum (L.) Kuhn.	Bracken
	Ranunculus uncinatus D. Don	Little buttercup
	Rumex acetosella L.	Sheep sorrel
	Smilacina racemosa (L.) Desf.	False spikenard
	Smilacina stellata (L.) Desf.	Starry solomon-plume
	Stachys L. spp.	Hedge-nettle
	Tellima grandiflora (Pursh) Dougl.	Fringecup
	Thalictrum L. spp.	Meadowrue
	Trientalis latifolia Hook.	Western starflower
	Trillium ovatum Pursh	White trillium
	Urtica dioica var. lyallii (Wats.) Hitchc.	Stinging nettle
	Vancouveria hexandra (Hook.) Morr. & Dec.	White inside-out-flower
	Vicia L. spp.	Vetch
	Viola glabella Nutt.	Stream violet
	Viola nuttallii var. praemorsa (Dougl.) Wats.	Canary violet

<sup>&</sup>lt;sup>a</sup> Nomenclature follows Hitchcock and Cronquist (1976).

Table 2—Temperatures and precipitation for the valley floor, foothills of the Coast Range, and the Coast Range, Yamhill County, OR.

Item	Valley floor	Foothills Coast Range	Coast Range
January maximum temperature	7 °C (45 °F)	6 °C (44 °F)	7 °C (45 °F)
January minimum temperature	0.5 °C (31 °)	-0.5 °C (31 °F)	-0.5 °C (31 °F)
July maximum temperature	28 °C (83 °F)	26 °C (79 °F)	25 °C (77 °F)
July maximum temperature	9 °C (49 °F)	10 °C (50 °F)	7 °C (46 °F)
Average annual precipitation	109 cm (43 in)	158 m (62.1 in)	323 cm (127.2 in)

<sup>&</sup>lt;sup>a</sup> Sternes, Gilbert L. 1964. The climate of Yamhill County. Weather Bureau State Climatologist, 310 Post Office Building, 511 NW Broadway, Portland, OR 97209. 26 p.

Table 3—Cryptograms collected in The Butte Research Natural Area.  $^{\rm a}$ 

Class	Family	Genus and species
Hepaticae	- "	- "
(liverworts)b	Porelleaceae	Porella navicularis
	Lophocoleaceae	Chiloscyphus polyanthus
Lichenae		
(lichens)c	Strictaceae	Lobaria oregana
,	Peltigeraceae	Peltigera polydactyla
	Parmeliaceae	Parmelia sulcata
	Sphaerophoraceae	Sphaerophorus globosus
	Lecanoraceae	Ochrolechia pallescens
Musci		
(mosses)d	Dicranaceae	Dicranus fuscescens
(11100000)		Dicranus tauricum
	Grimmiaceae	Rhacomitrium heterostichum
		Rhacomitrium varium
	Cryphaeceae	Dendroalsia abietina
	Brachytheciaceae	Isothecium stoloniferum
	•	Brachythecium frigidum
		Homalothecium fulgenscens
	Hypnaceae	Hypnum subimponens
	Rhytidiaceae	Rhytidiadelphus triquetrus

 $<sup>^{\</sup>rm a}$  Identification of cryptograms by Glenn Walthall, Portland Audobon Society.

<sup>&</sup>lt;sup>b</sup> Nomenclature follows Stotler and Crandall-Stotler (1977).

c Nomenclature follows Hale and Culberson (1975).

<sup>&</sup>lt;sup>d</sup> Nomenclature follows Lawton (1971).

Table 4—Mammals in The Butte Research Natural Area.\*

Order	Scientific name	Common name
Insectivora	Neurotrichus gibbsi	Shrew-mole
	Scapanus orarius	Pacific mole
	Sorex pacificus	Pacific shrew
	Sorex trowbridgei	Trowbridge shrew
	Sorex vagrans	Vagrant shrew
Chiroptera	Eptesicus fuscus	Big brown bat
	Myotis lucifugus	Little brown myotis
Lagomorpha	Sylvilagus bachmani	Brush rabbit
Rodentia	Aplodontia rufa	Mountain beaver
	Clethrionomys occidentalis	California redbacked vole
	Erethizon dorsatum	Porcupine
	Eutamias townsendi	Townsend's chipmunk
	Glaucomys sabrinus	Northern flying squirrel
	Microtus longicaudus	Longtail vole
	Microtus oregoni	Oregon vole
	Microtus townsendi	Townsend vole
	Neotoma cinerea	Bushytail woodrat
	Peromyscus maniculatus	Deer mouse
	Phenacomys longicaudus	Tree phenacomys
	Sciurus griseus	Western gray squirrel
	Tamiasciurus douglasi	Chickaree
	Thomomys mazama	Mazama pocket gopher
	Zapus trinotatus	Pacific jumping mouse
Carnivora	Canis latrans	Coyote
	Lynx rufus	Bobcat
	Mephitis mephitis	Striped skunk
	Spilogale putorius	Spotted skunk
	Urocyon cinereoargenteus	Gray fox
	Ursus americanus	Black bear
Artiodactyla	Odocoileus hemionus	Blacktail deer

<sup>&</sup>lt;sup>a</sup> Nomenclature follows Burt and Grossenheider (1976). Mammals listed are believed to use the area at some time of year. Information supplied by Wayne Logan, wildlife biologist, U.S. Department of the Interior, Bureau of Land Management, Salem, Oregon.

Table 5—Birds in The Butte Research Natural Area.\*

Order	Scientific name	Common name
Falconiformes	Accipiter cooperii	Cooper's hawk
	Accipiter striatus	Sharp-shinned hawk
	Buteo jamaicensis	Red-tailed hawk
	Cathartes aura	Turkey vulture
G W		D # 1
Galliformes	bonasa umbellus	Ruffed grouse
	Callipepla californica	California quail
Columbiformes	Columba fasciata	Band-tailed pigeon
	Zenaida macroura	Mourning dove
Ct : -: C	A	No. dlama and all days l
Strigiformes	Aegolius acadicus	Northern saw-whet owl
	Bubo virginianus	Great horned owl
	Glaucidium gnoma	Northern pygmy-owl
	Otus kennicottii	Western screech-owl
	Tyto alba	Barn owl
Apodiformes	Selasphorus rufus	Rufous hummingbird
Piciformes	Colaptes auratus	Common flicker
	Dryocopus pileatus	Pileated woodpecker
	Picoides pubescens	Downy woodpecker
	Picoides villosus	Hairy woodpecker
	Sphyrapicus varius	Yellow-bellied sapsucker
Passeriformes	Aphelocoma coerulescens	Scrub jay
rassernormes	Carduelis pinus	Pine siskin
	Carpodacus cassinii	Cassin's finch
	Catharus guttatus	Hermit thrush
	Catharus ustulatus	Swainson thrush
	Certhia americana	
		Brown creeper
	Coccothraustes vespertinus	Evening grosbeak
	Contopus borealis	Olive-sided flycatcher
	Contopus sordidulus	Western wood-pewee
	Corvus branchyrhynchos	American crow
	Corvus corax	Common raven
	Cyonocitta stelleri	Steller's jay
	Dendroica coronata	Yellow-rumped warbler
	Dendroica occidentalis	Hermit warbler
	Empidonax hammondii	Hammond's flycatcher
	Ixoreus naevius	Varied thrush
	Junco hyemalis	Dark-eyed junco
	Melospiza Melodia	Song sparrow
	Myadestes townsendi	Townsend's solitaire
	Parus gambeli	Mountain chickadee
	Parus rufuscens	Chestnut-backed chickadee

Table 5—Birds in The Butte Research Natural Area.\*

Order	Scientific name	Common name
	Regulus calendula	Ruby-crowned kinglet
	Regulus satrapa	Golden-crowned kinglet
	Sialia mexicana	Western bluebird
	Sitta canadensis	Red-breasted nuthatch
	Troglodytes troglodytes	Winter wren
	Turdus migratorius	American robin
	Vireo huttoni	Hutton's vireo

<sup>&</sup>lt;sup>a</sup> Nomenclature follows Chandler and others (1983). Birds listed are believed to use the area at some time of year. Information supplied by Wayne Logan, wildlife biologist, U.S. Department of the Interior, Bureau of Land Management, Salem, Oregon.

Table 6—Reptiles and amphibians in The Butte Research Natural Area.\*

Order	Scientific name	Common name
Anura	Bufo boreas	Western toad
	Hyla regilla	Pacific treefrog
	Rana boylei	Foothill yellow-legged frog
Caudata	Ambystoma gracile	Northwestern salamander
	Plethodon dunni	Dunn's salamander
	Rhyacotriton olympicus	Olympic salamander
	Taricha granulosa	Rough-skinned newt
Squamata	Charina bottae	Rubber boa
	Gerrhonotus coeruleus	Northern alligator lizard
	Pituophis melanoleucus	Gopher snake
	Thamnophi elegans	Western terrestrial garter snake
	Thamnophis sirtalis	Common garter snake

<sup>&</sup>lt;sup>a</sup> Nomenclature follows Stebbins (1966). Reptiles and amphibians listed are believed to use the area at some time of year. Information supplied by Wayne Logan, wildlife biologist, U.S. Department of the Interior, Bureau of Land Management, Salem, Oregon.



The Forest Service of the U.S. Department of Agriculture is dedicated to the principle of multiple use management of the Nation's forest resources for sustained yields of wood, water, forage, wildlife, and recreation. Through forestry research, cooperation with the States and private forest owners, and management of the National Forests and National Grasslands, it strives — as directed by Congress — to provide increasingly greater service to a growing Nation.

The U.S. Department of Agriculture is an Equal Opportunity Employer. Applicants for all Department programs will be given equal consideration without regard to age, race, color, sex, religion, or national origin.

Pacific Northwest Research Station 319 S.W. Pine St. P.O. Box 3890 Portland, Oregon 97208-3890